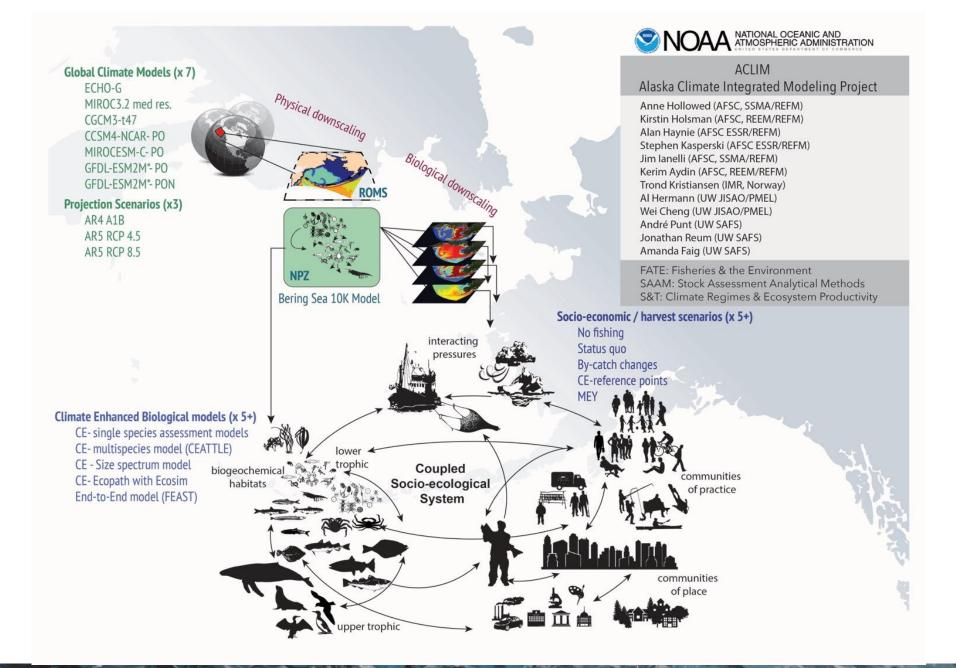
Observation: High latitude oceans are changing

Action: Develop coordinated international ecosystem monitoring programs that include use of advanced technologies to track ecosystem change and provide sufficient information needed to support ecosystem based management of marine resources.

Coupled socio-ecological models are revealing that there is much at stake

Action. Explore the performance of adaptation options under future climate scenarios using socioecological models to inform the public of the risks of climate change.

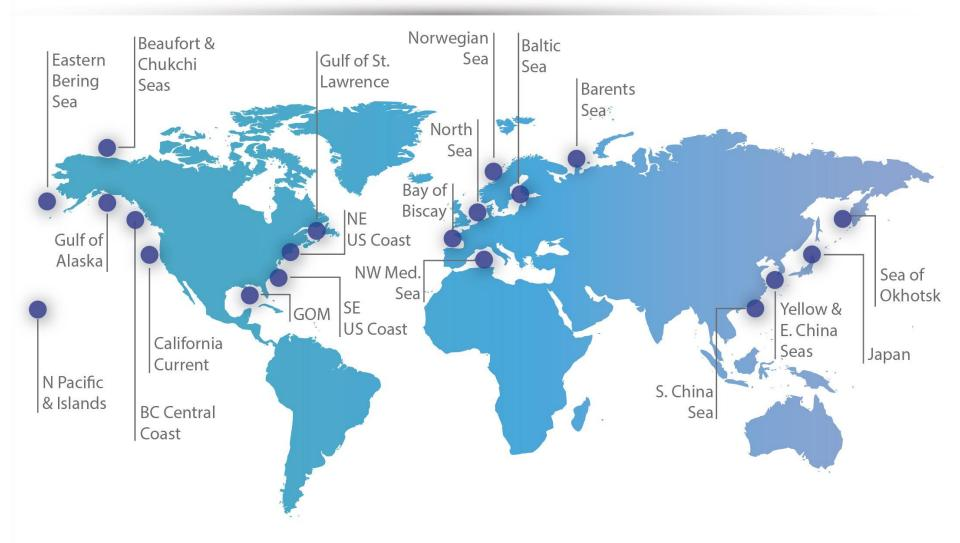


NOAA FISHERIES

Timely communication of scientific advancements is needed.

Action: Extend multi-model inter-comparison projects to include regional socio-ecological modeling networks that utilize high resolution ocean habitat models for exploration of climate impacts on future trans-boundary movements and population dynamics through interdisciplinary, international collaborations with global climate modeling teams.

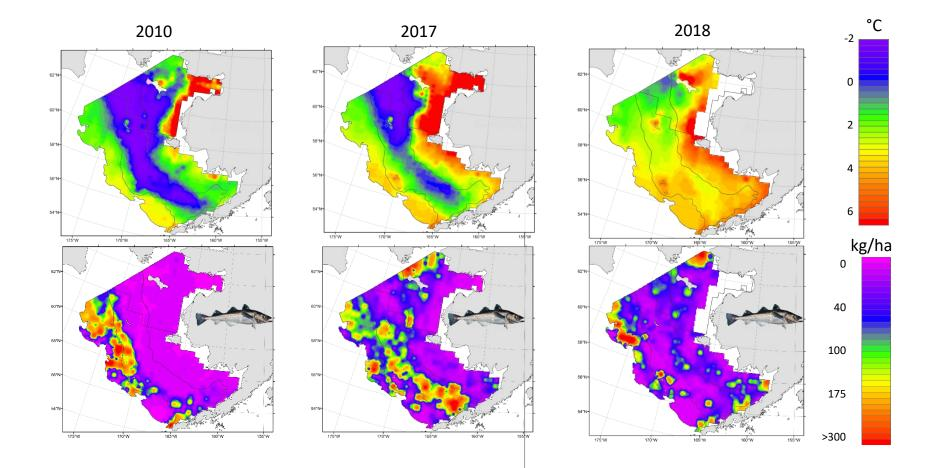
SICCME/S-CCME Regional Modeling Nodes



ICES-PICES Strategic Initiative on Climate Change Effects on Marine Ecosystems

Observed Eastern Bering Sea bottom trawl survey Mean bottom temperature and pollock CPUE

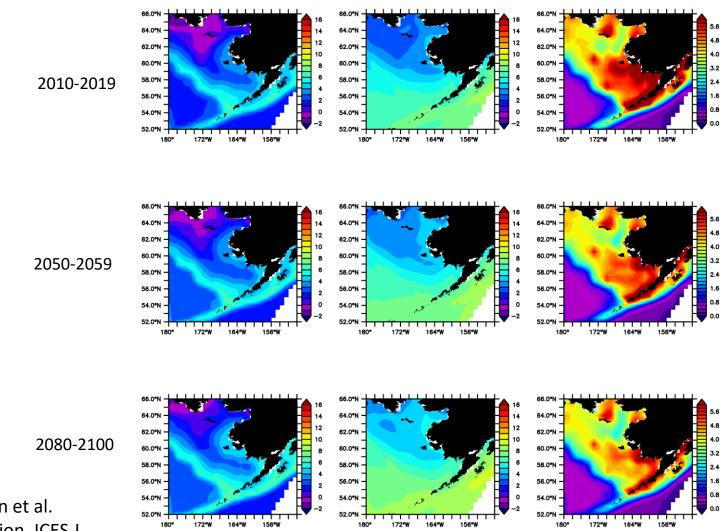
Stevenson and Lauth, In revision Polar Biology; Data from Robert Lauth, Alaska Fisheries Science Center



Bottom Temp.

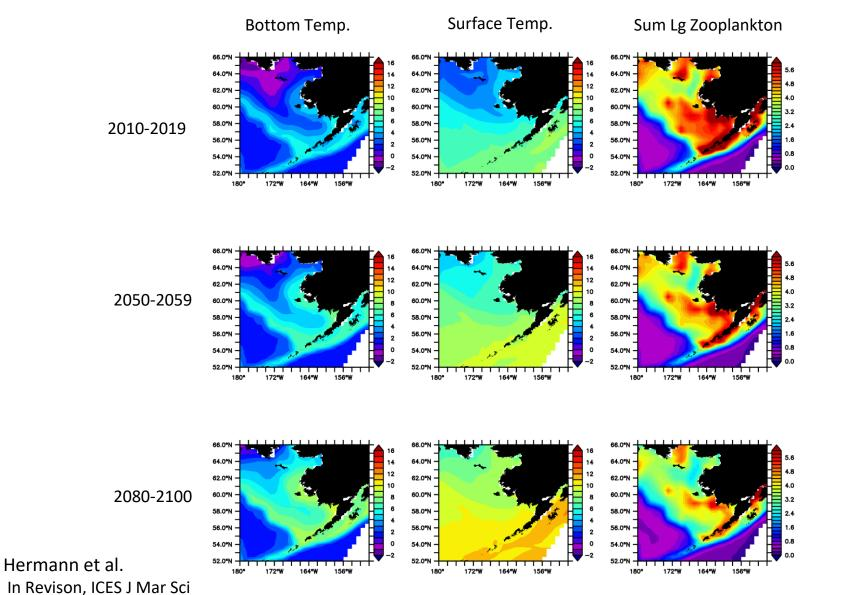
Surface Temp.

Sum Lg Zooplankton



Annual Ensemble of Vertical Averages (MIROC & GFDL) RCP 4.5

Hermann et al. In Revision, ICES J Mar Sci.



Annual Ensemble of Vertical Averages (MIROC, CESM & GFDL) RCP 8.5

NOAA FISHERIES